



- Town
- Village

Roads

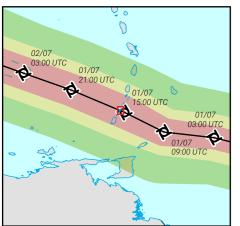
- ----- Secondary road
- Tertiary / unclassified road

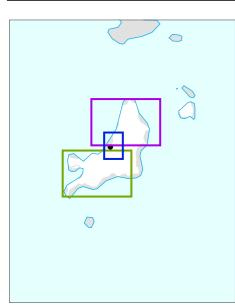
Points of Interest

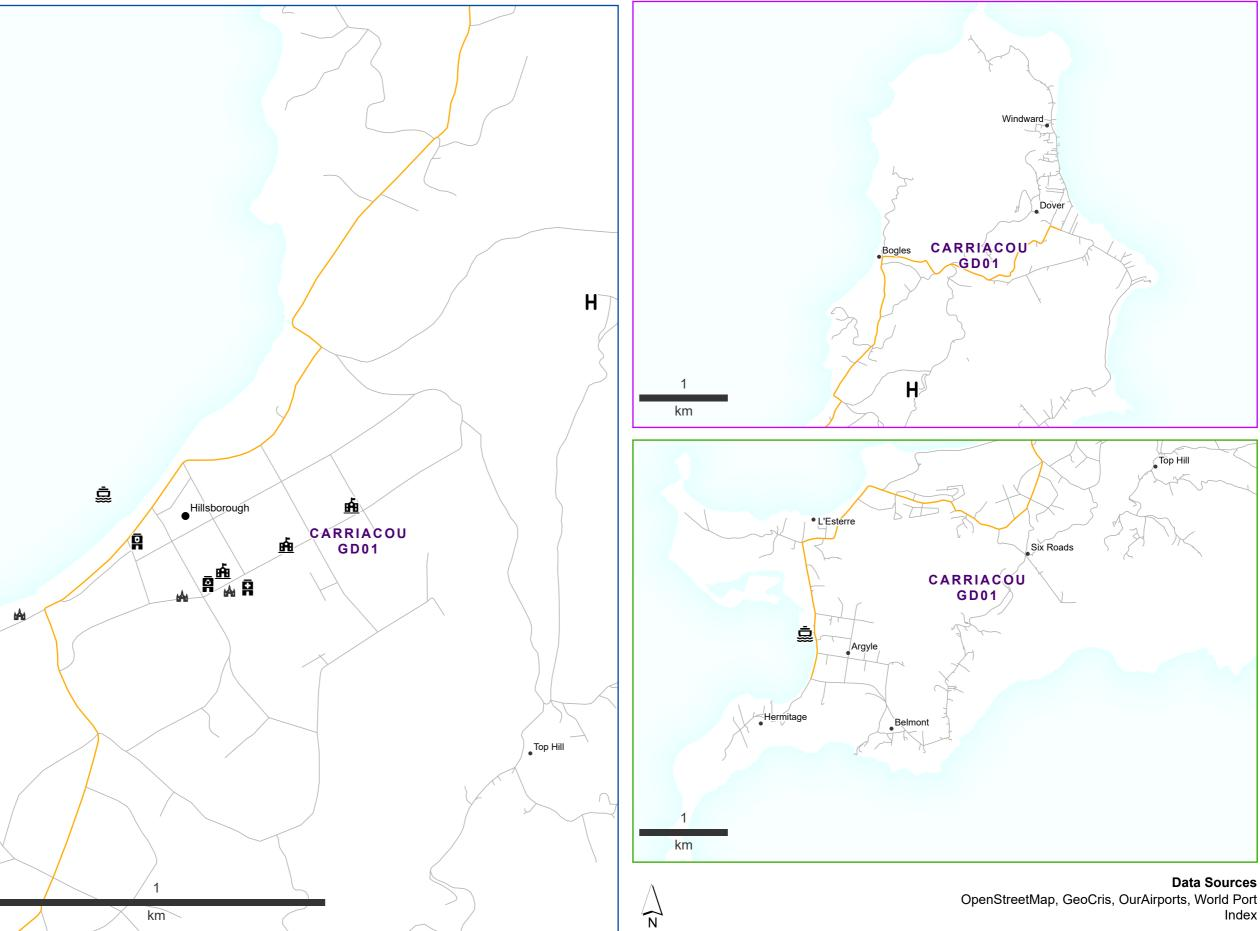
- Community Centre
- Ferry Terminal ā
- Place of Worship A
- ٥ Police
- <u>fi</u> School

Health Facilities

- **H** hospital
- **R** clinic







The boundaries and names shown and the designations used on this map do not imply official endorsement or acceptance by the United Nations or MapAction.

MA014 v01