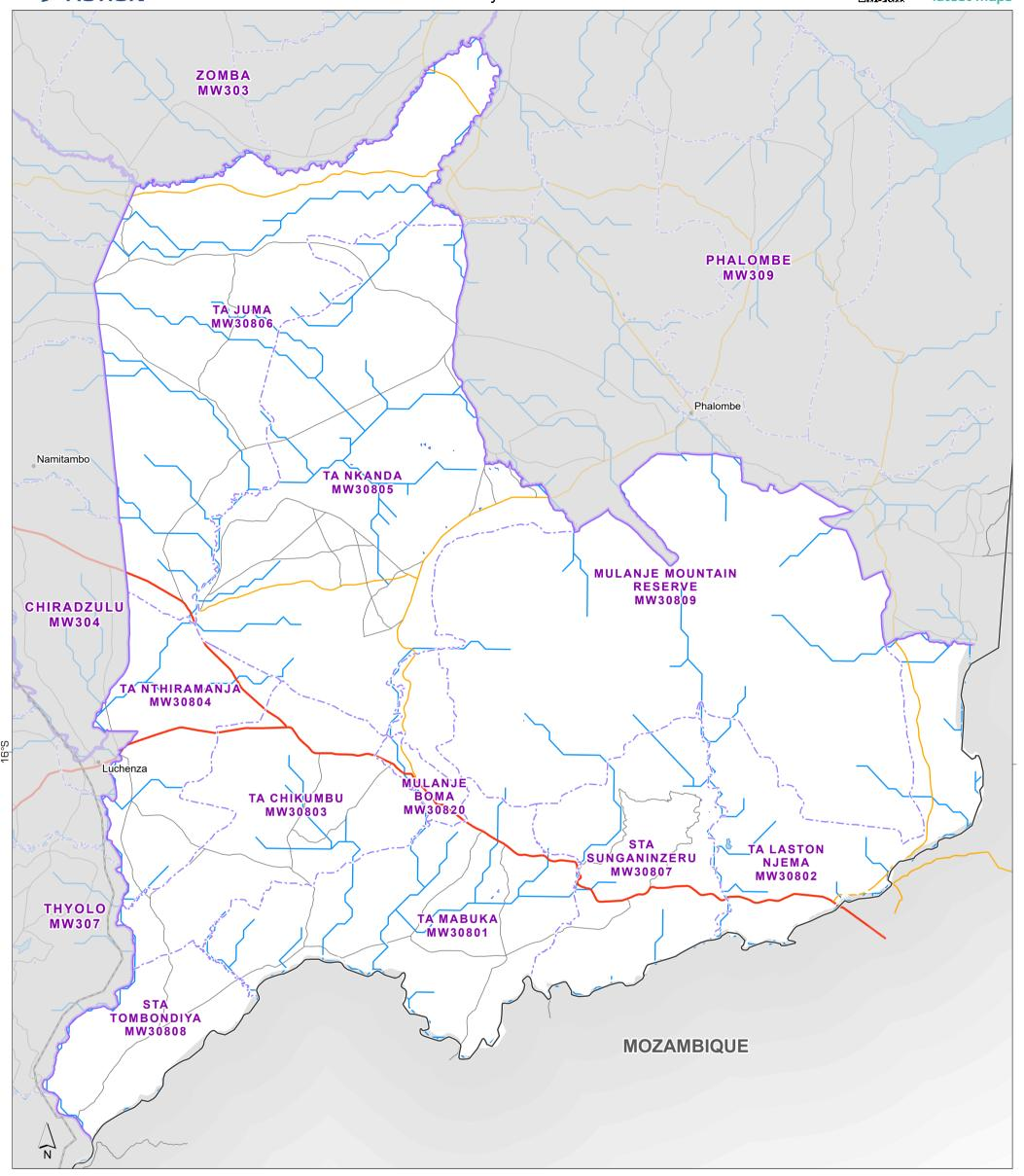


MA005 v01 Scan for latest maps



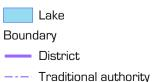



Map Series map showing Traditional Authorities in individual Districts, also showing main settlements, transport links and water features





Physical River





The boundaries and names shown and the designations used on this map do not imply official endorsement or acceptance by the United Nations or MapAction.

Supported by USAID's Bureau for Humanitarian Assistance (BHA)

Data Sources

OpenStreetMap, Our Airports, Malawi National Statistics Office, World Food Programme, GADM, Hydrosheds, UN

Datum

Created 14/03/2023

10

UTC+02:00 Projection & WGS_1984_UTM_Zone_36S WGS 1984

GLIDE Number FL-2023-000037-MWI

Produced by MapAction https://mapaction.org malawi.2023@mapaction.org