Data Sources

NEMO, OpenStreetMap

Map created by MapAction (14/06/2024)

Supported by German Federal Foreign Office

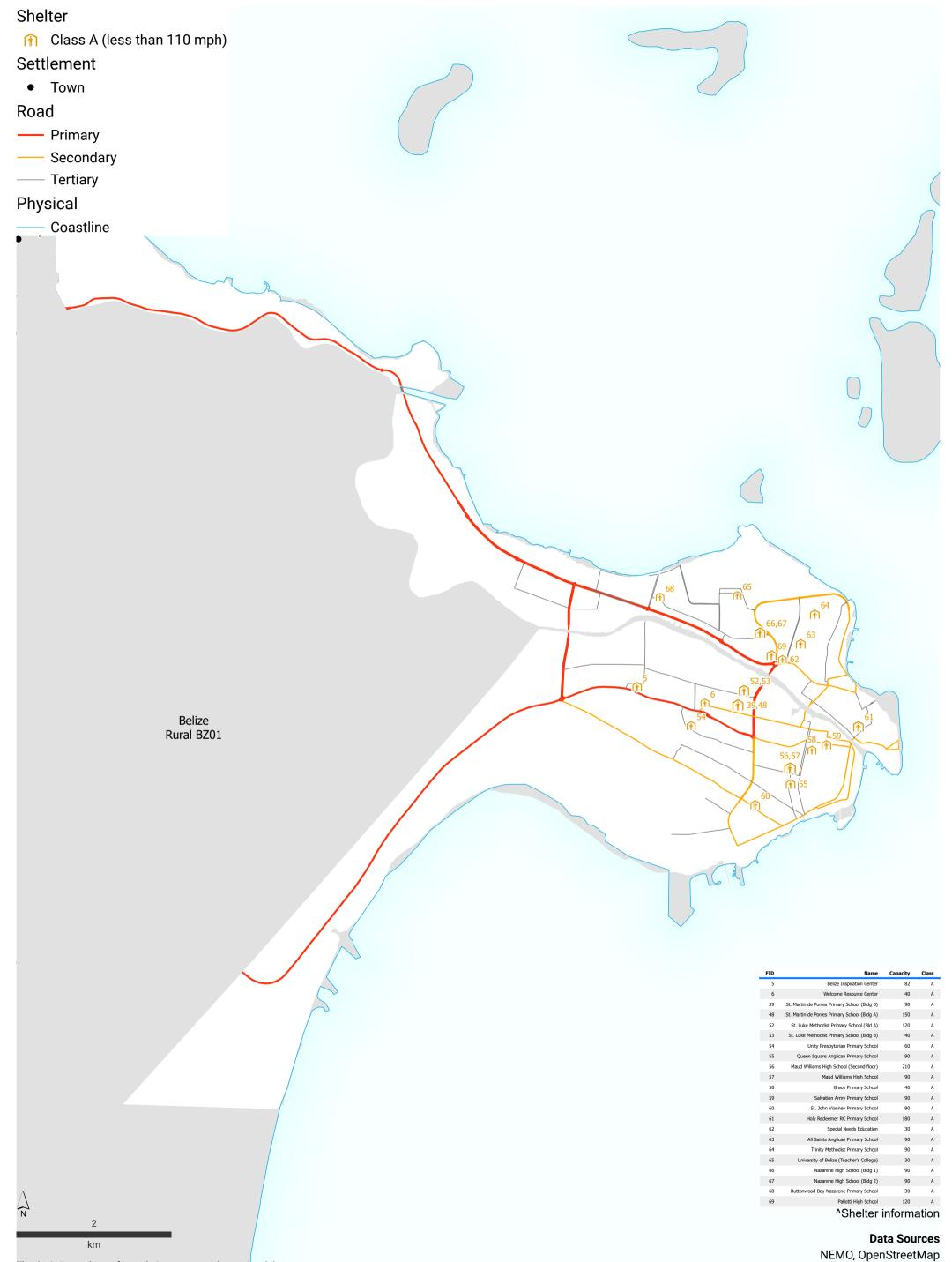
km

depiction and use of boundaries, names and associated data

shown here do not imply endorsement or acceptance by MapAction.

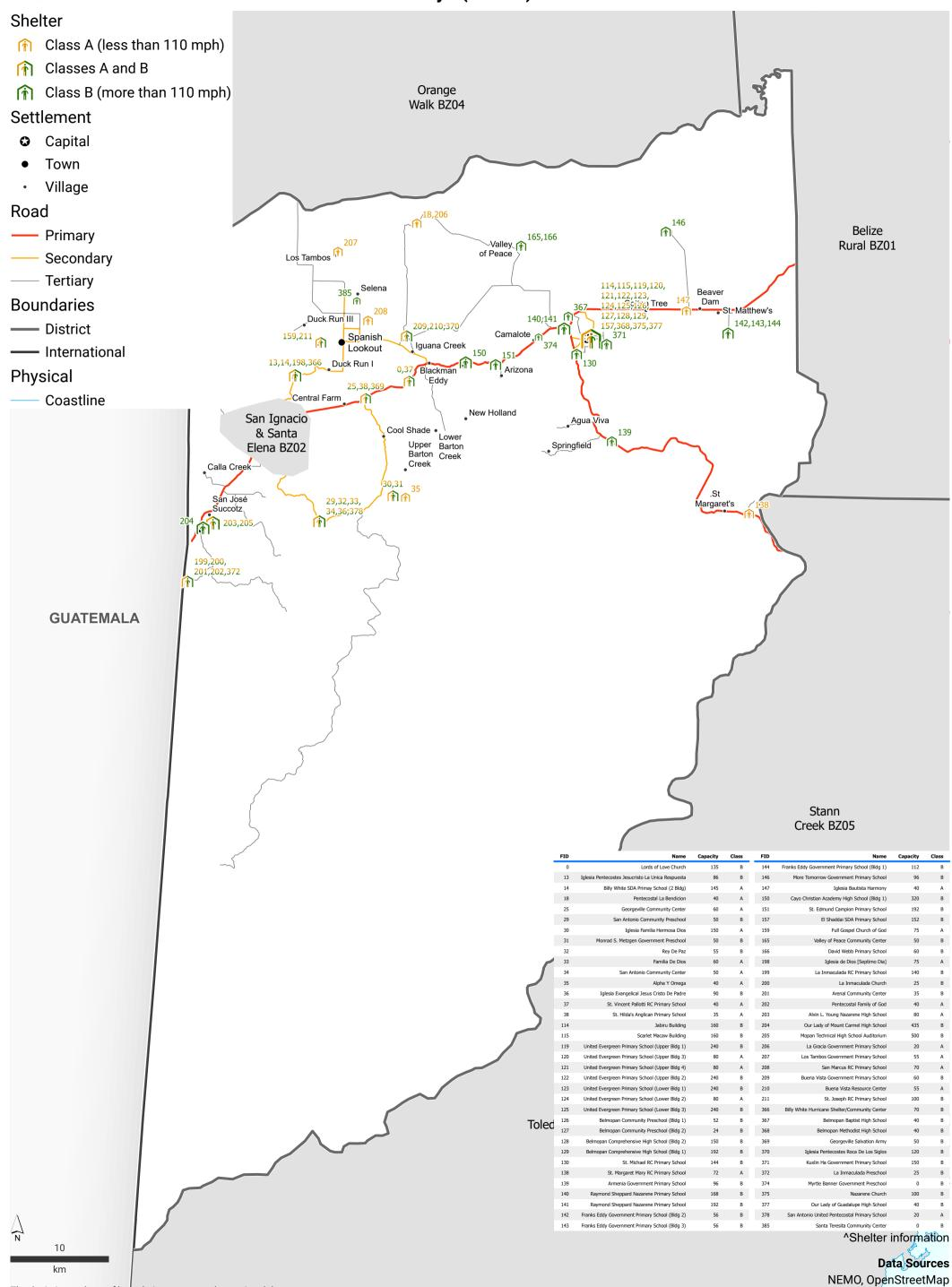


Belize: Wildfires Shelter locations for district: Belize Urban (BZ01U)



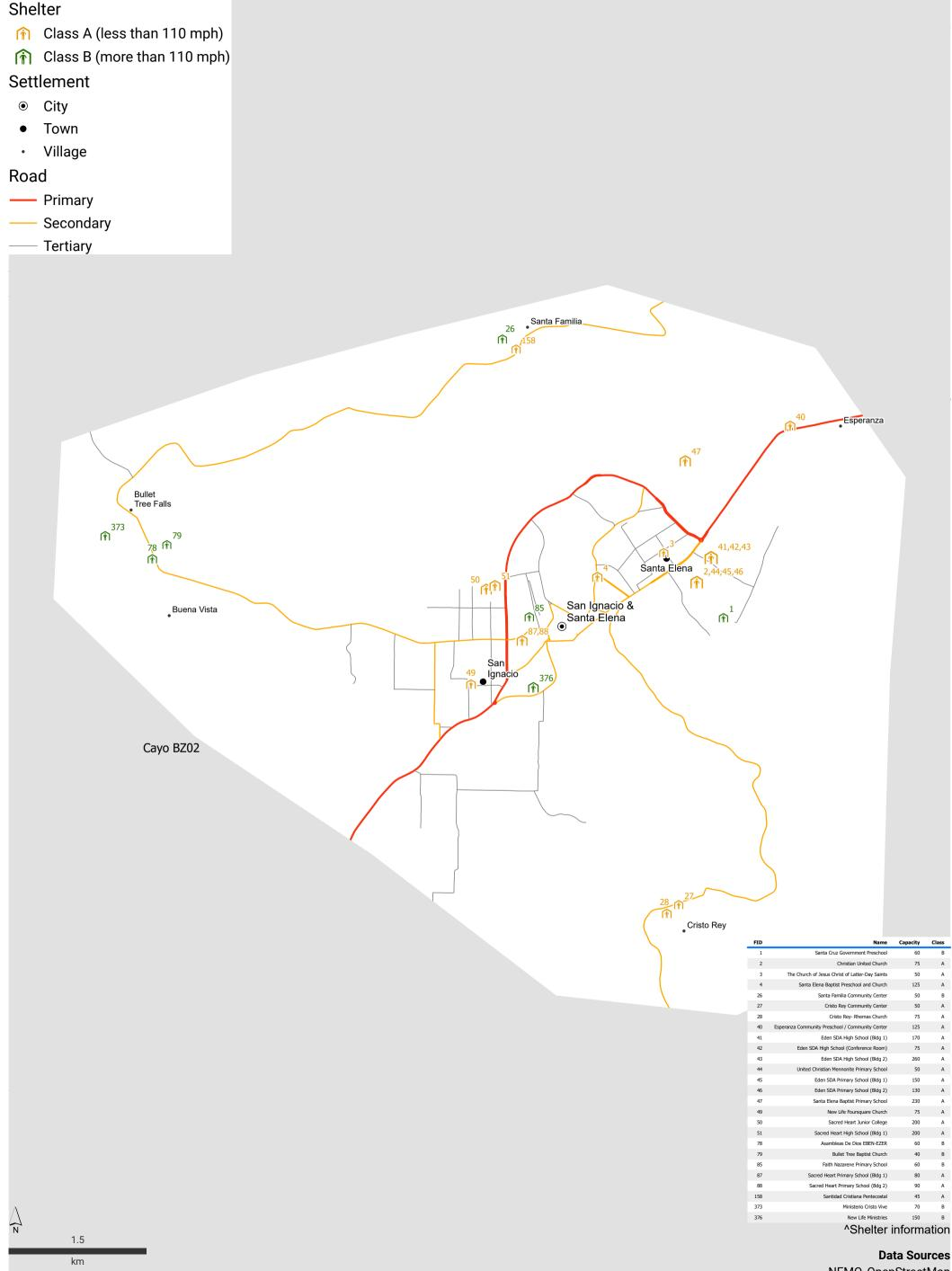


Belize: Wildfires Shelter locations for district: Cayo (BZ02R)



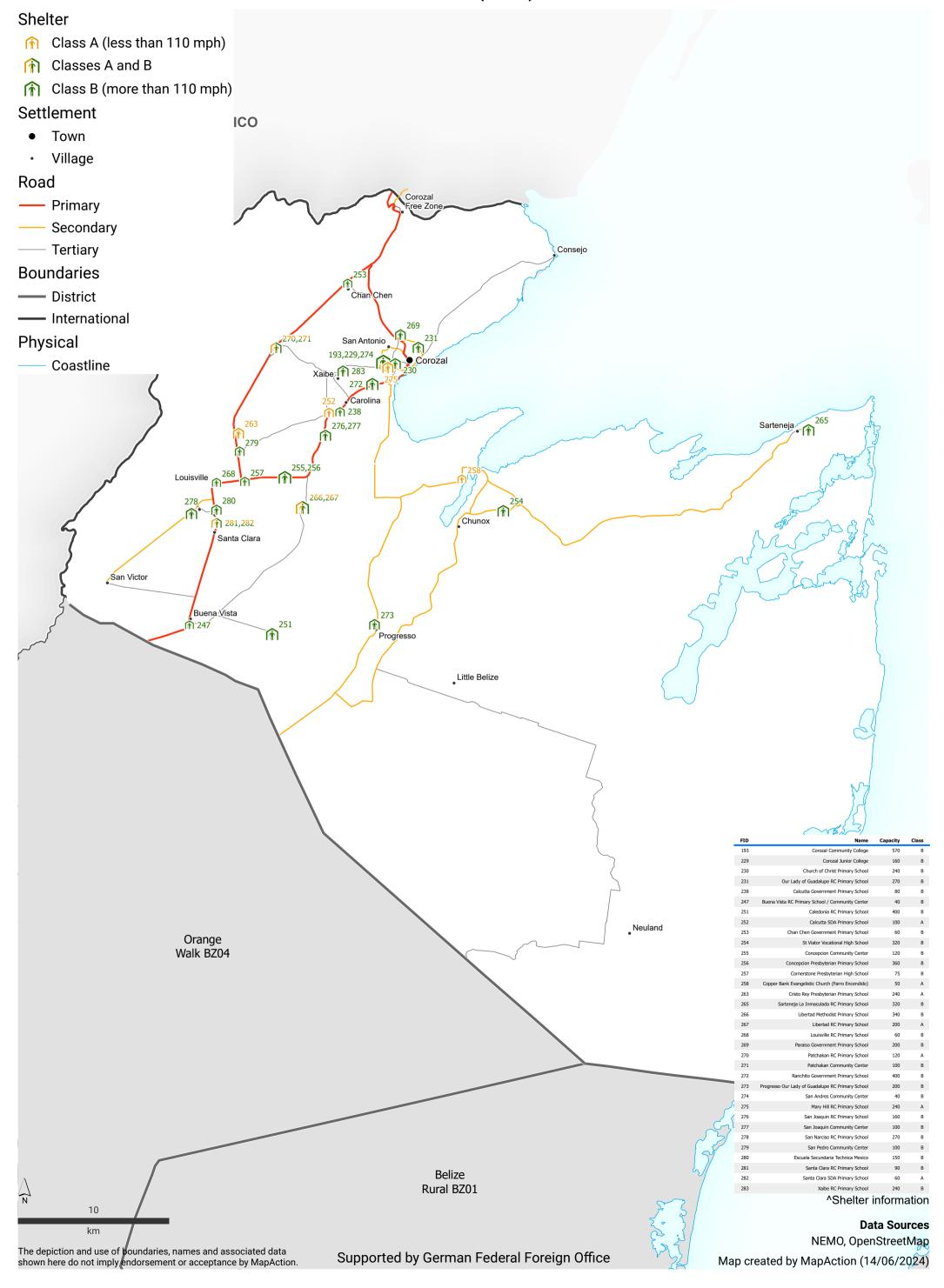


Belize: Wildfires Shelter locations for district: San Ignacio & Santa Elena (BZ02U)



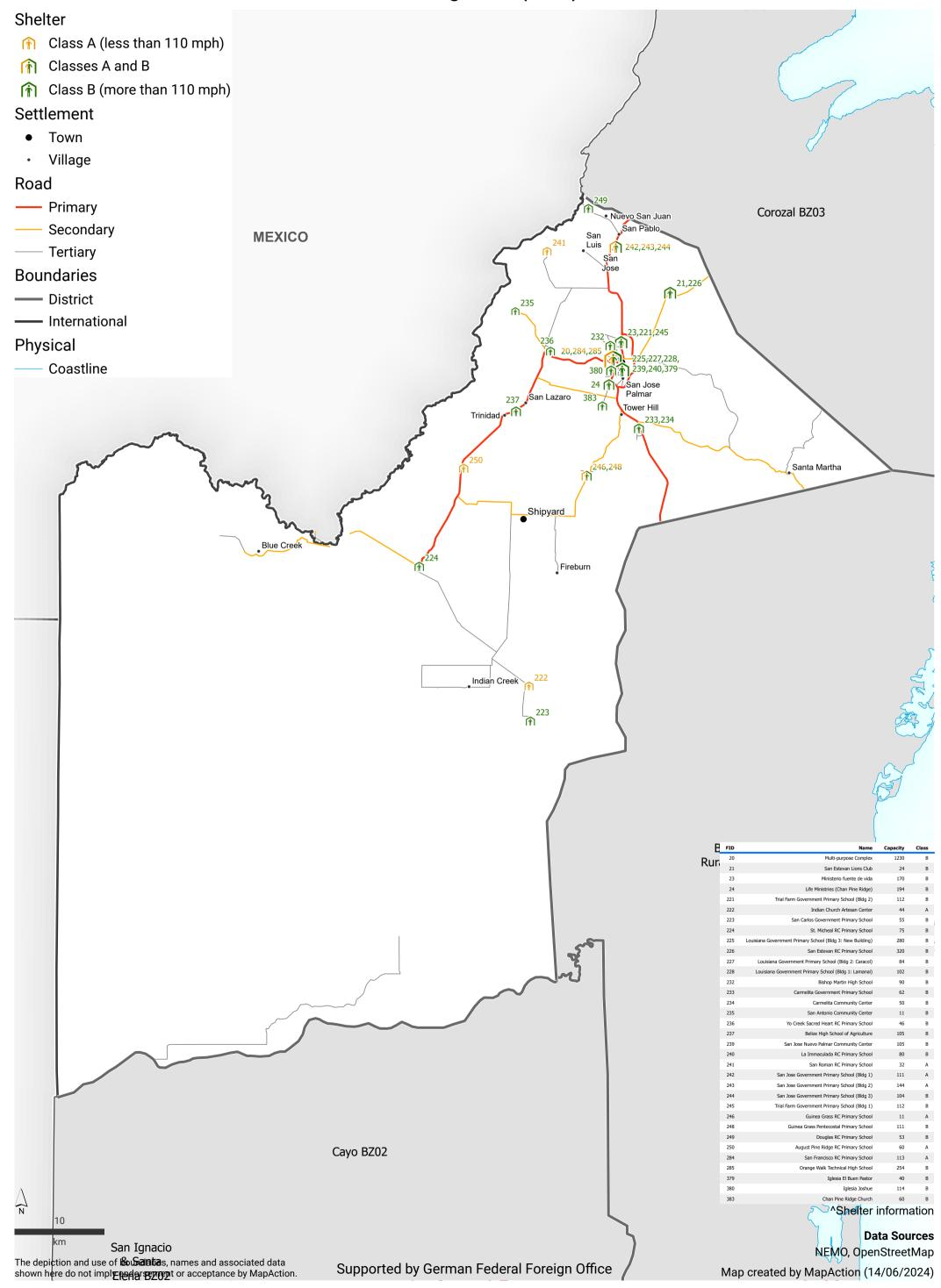
Belize: Wildfires

Shelter locations for district: Corozal (BZ03)



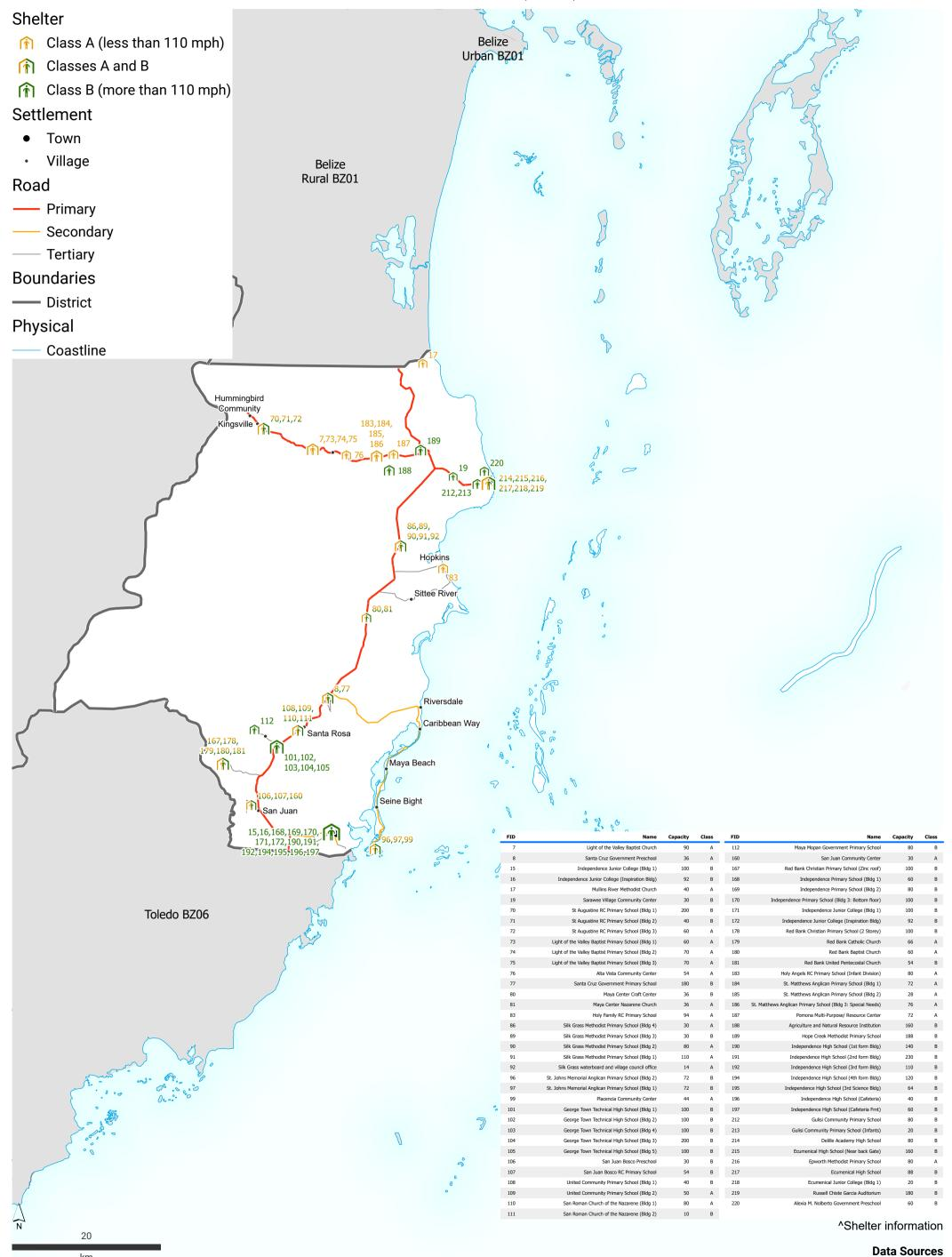


Belize: Wildfires
Shelter locations for district: Orange Walk (BZ04)





Belize: Wildfires Shelter locations for district: Stann Creek (BZ05)

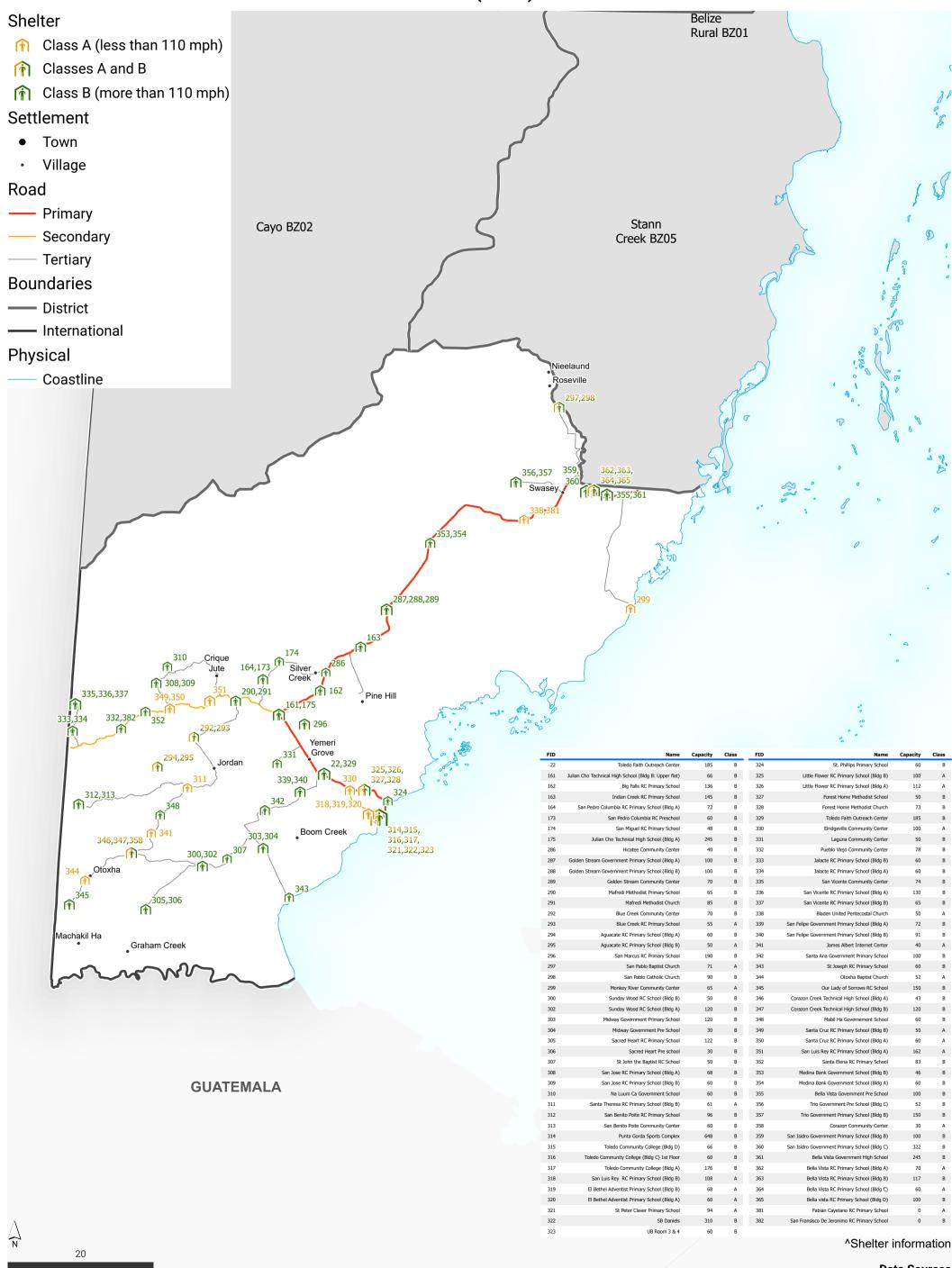


NEMO, OpenStreetMap

km



Belize: Wildfires Shelter locations for district: Toledo (BZ06)



km