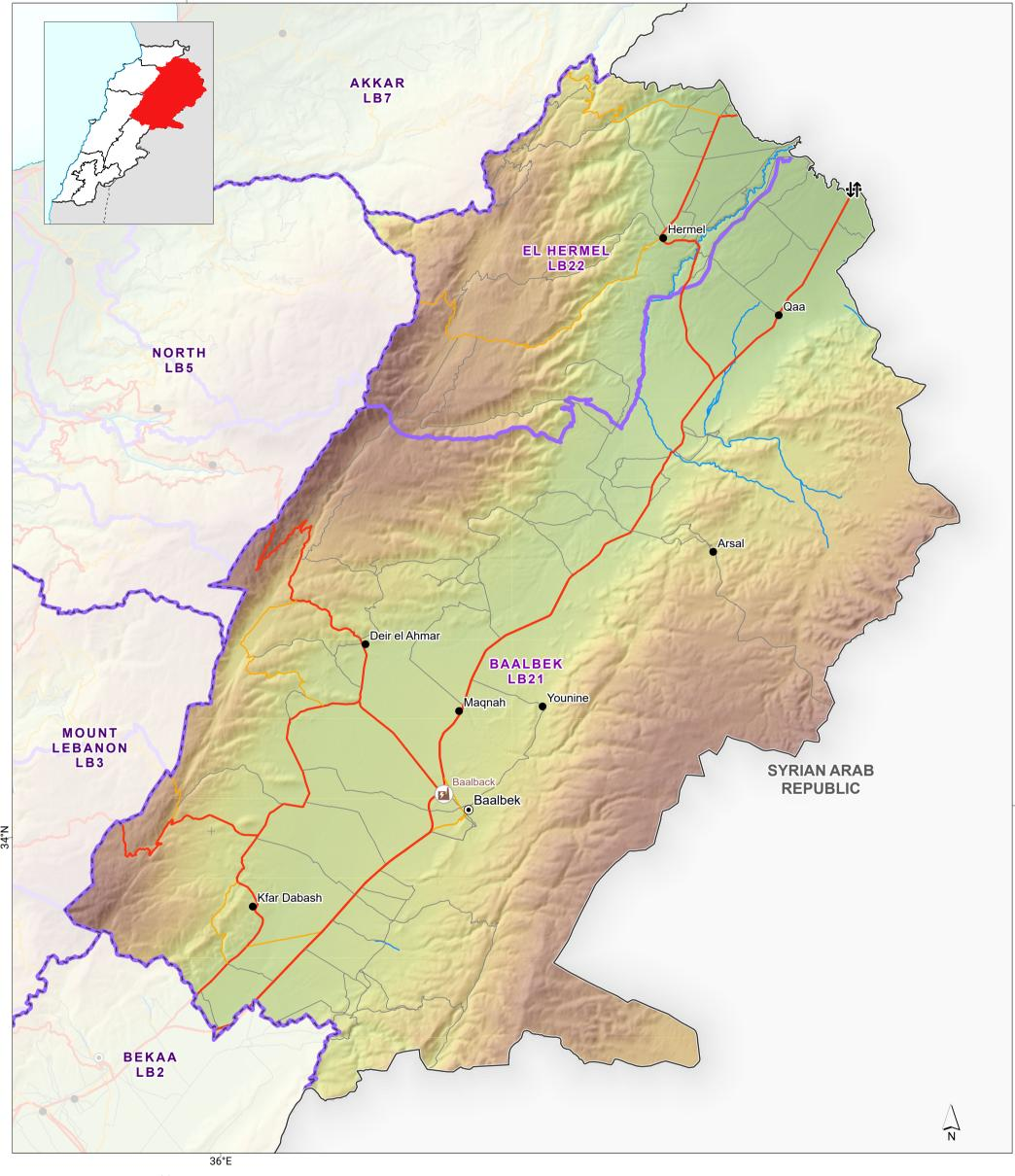
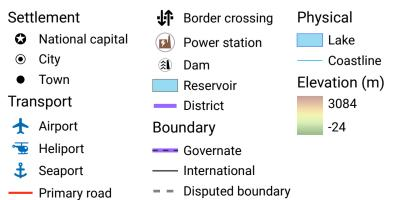
Lebanon
Reference map for governate: Baalbek-El Hermel (LB8)






Secondary road Tertiary road

Data Sources

Council for Development and Reconstruction (CDR), OpenStreetMap, GMTED, OurAirports, World Port Index, Geodar, UN, WFP, Global Powe Plant Data base

The boundaries and names shown and the designations used on this map do not imply official endorsement or acceptance by the United Nations or MapAction.



Created 22 Nov 2024 / 14:55

Projection & UTM zone 36N WGS 1984 Datum

Produced by MapAction https://mapaction.org info@mapaction.org